

# 2011 Census: Walsall Ward Profiles



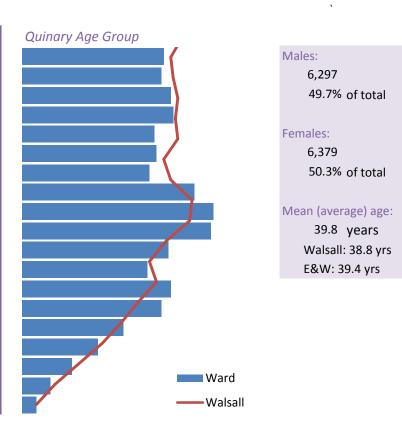
# Brownhills

## WHO WE ARE

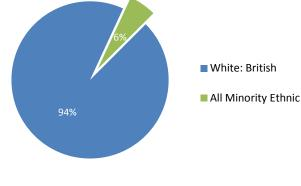
#### **Population:**

otal resident population:	12,676	Broad age grou	Broad age group		Ward %	Walsall %	E&W %	
Proportion of borough total:	4.7%	Children	(0-15)	2,477	19.5	20.9	18.9	ľ
Change since 2001:	0.3%	Working Age	(16-64)	7,996	63.1	62.1	64.7	l
		Older People	(65+)	2,203	17.4	17.0	16.4	ļ

Age Group	Total	Ward %	Walsall %	E&W %
0-4	763	6.0	6.8	6.2
5-9	751	5.9	6.3	5.6
10-14	797	6.3	6.4	5.8
15-19	815	6.4	6.6	6.3
20-24	706	5.6	6.5	6.8
25-29	722	5.7	6.6	6.8
30-34	690	5.4	6.0	6.6
35-39	923	7.3	6.3	6.7
40-44	1033	8.1	7.2	7.3
45-49	1015	8.0	7.1	7.3
50-54	780	6.2	6.1	6.4
55-59	678	5.3	5.4	5.7
60-64	800	6.3	5.7	6.0
65-69	751	5.9	4.9	4.8
70-74	546	4.3	4.2	3.9
75-79	408	3.2	3.4	3.2
80-84	269	2.1	2.4	2.4
85-89	158	1.2	1.4	1.5
90+	71	0.6	0.6	0.8



**Ethnicity:** 



375 (3% of residents)

Percentage of total population: 5.6% Change since 2001: 36.6% Total Ward % Walsall % **Ethnic Group** 

Total minority ethnic residents\*:

White: British	11,961	94.4	76.9	80.5
White: Other	178	1.4	1.9	5.5
Mixed	156	1.2	2.7	2.2
Asian	236	1.9	15.2	7.5
Black	120	0.9	2.4	3.3
Other	25	0.2	0.8	1.0

715

\* Non-White British

44 (0.9% of households)

Residents born outside the UK:

E&W %

#### Religion: All usual residents

Religion	Total	Ward %	Walsall %	E&W %
Christian	8,606	67.9	59.0	59.3
Muslim	55	0.4	8.2	4.8
Sikh	78	0.6	4.3	0.8
Hindu	45	0.4	1.7	1.5
Buddhist	31	0.2	0.2	0.4
Jewish	4	0.0	0.0	0.5
Other religion	53	0.4	0.5	0.4
No religion	3,063	24.2	20.0	25.1
Not stated	741	5.8	6.0	7.2

#### Marital Status: All residents aged 16 and above

Marital Status	Total	Ward %	Walsall %	E&W %
Single	3,221	31.6	32.9	34.6
Married	4,929	48.3	48.2	46.6
Civil Partnership	18	0.2	0.1	0.2
Separated	256	2.5	2.7	2.6
Divorced	980	9.6	8.3	9.0
Widowed	795	7.8	7.9	7.0

### HOW WE LIVE

Households: All household spaces with at least one usual resident

Household Composition	Total	Ward %	Walsall %	E&W %
Family: Couple	2,461	47.6	43.4	43.0
Family : Lone parent	576	11.1	12.0	10.6
One person: Below 65	723	14.0	15.7	17.8
One person: Over 65	663	12.8	12.8	12.4
Other household types	750	14.5	16.1	16.1

#### **Tenure:** All household spaces with at least one usual resident

Tenure	Total	Ward %	Walsall %	E&W %
Owned outright	1,569	30.3	31.1	30.8
Owned mortgage	1,907	36.9	31.9	33.5
Socially rented	1,163	22.5	24.1	17.6
Privately rented	468	9.0	11.7	16.7
Living rent-free	66	1.3	1.3	1.4



Car Availability: All household spaces with at least one usual resident

Household has:	Total	Ward %	Walsall %	E&W %
No car/van	1,231	23.8	28.8	25.6
1 car/van	2,096	40.5	41.9	42.2
2 + cars/vans	1,846	35.7	29.3	32.2
Average cars per household:		1.2	1.1	1.2

#### Health and Unpaid Care: All

All usual residents

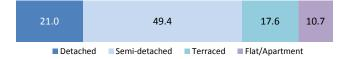
	Total	Ward %	Walsall %	E&W %		
General health is:						
V. Good/Good	9,692	76.5	77.3	81.2		
Fair	2,022	16.0	15.5	13.2		
Bad/V. Bad	962	7.6	7.2	5.6		
Day to day acti	Day to day activities are:					
Limited a little	1,335	10.5	10.3	9.4		
Limited a lot	1,424	11.2	10.4	8.5		
Providing unpai	id care to so	meone per v	week for:			
1-19 hours	772	6.1	6.3	6.5		
20-49 hours	248	2.0	1.8	1.4		
50+ hours	463	3.7	3.3	2.4		

Ward area:	724 hectares
(7	7% of borough area)
Population density:	18 persons per ha
	(Walsall average= 26)

Households with at least one u	isual resident:	5,173
Change since 2001: Proportion of borough total:	0.4% 4.8%	
Average household size: Household spaces with no usu	2.5 residents per (Walsall averages sal residents:	

#### **Type:** All household spaces

Туре	Total	Ward %	Walsall %	E&W %
Detached	1,117	21.0	18.2	22.6
Semi-detached	2,621	49.4	42.1	30.7
Terraced	934	17.6	22.3	24.7
Flat/Apartment	570	10.7	17.2	21.6
Caravan/Mobile	65	1.2	0.2	0.4



#### Amenities: All household spaces with at least one usual resident

Household has:	Total	Ward %	Walsall %	E&W %
No central heat	95	1.8	2.8	2.7
Overcrowded*	249	4.8	6.5	8.5
Average number rooms:		5.4	5.4	5.4
Average number	bedrooms:	2.7	2.7	2.7

\*ONS measure - based on (room) occupancy rating of -1 or less

#### WHAT WE DO

#### **Economic Status:**

IS: All residents aged 16-74

#### Economically Active:

Active	Total	Ward %	Walsall %	E&W %
All	6,279	67.6	66.1	69.7
Males	3,411	73.3	72.8	74.9
Females	2,868	61.8	59.4	64.5
Employed full time	3,436	37.0	35.3	38.5
Employed part time	1,391	15.0	14.0	13.7
Self-employed	723	7.8	7.3	9.7
Unemployed	540	5.8	6.8	4.4
Full-time students	189	2.0	2.7	3.4

#### **Qualifications:** All residents aged 16 and above

Highest level achieved	Total	Ward %	Walsall %	E&W %
No qualifications	3,681	36.1	33.7	22.7
Level 1 (1-4 GCSEs or equivalent)	1,539	15.1	14.6	13.3
Level 2 (5+ GCSEs or equivalent)	1,677	16.4	15.3	15.3
Level 3 (2 A-levels or equivalent)	1,122	11.0	10.8	12.3
Level 4 (Degree or equivalent)	1,427	14.0	16.9	27.2
Apprenticeship	282	2.8	3.0	3.6
Other (including foreign quals)	471	4.6	5.7	5.7

#### Industry:

All residents aged 16-74 in employment

Industry	1	Total	Ward %	Walsall %	E&W %
A,B,D,E	Agriculture, mining, energy & water, waste management	127	2.2	1.8	2.3
с	Manufacturing	898	15.8	14.5	8.9
F	Construction	608	10.7	8.7	7.7
G	Wholesale and retail	1,123	19.8	19.3	15.9
н	Transport and storage	335	5.9	6.0	5.0
I.	Accommodation and food service	253	4.5	4.7	5.6
J	Information and communication	73	1.3	1.7	4.0
к	Finance and insurance	156	2.7	3.1	4.3
L	Real estate	84	1.5	1.5	1.4
м	Professional, scientific and technical activities	179	3.2	3.6	6.6
N	Administrative and support service	267	4.7	4.5	4.9
0	Public administration	233	4.1	4.7	6.0
Р	Education	494	8.7	9.6	9.9
Q	Health and social work	617	10.9	12.5	12.5
R,S,T,U	Other	232	4.1	3.9	5.0

Summary based on Key and Quick Statistics tables

Source: 2011 Census, Office for National Statistics © Crown Copyright 2013

www.ons.gov.uk/census

#### Contact:

Liz Connolly Strategic Regeneration, Walsall Council connollye@walsall.gov.uk 01922 65 4357 www.walsall.gov.uk/census Occupation: All residents aged 16-74 in employment

Occupation	Total	Ward %	Walsall %	E&W %
Managers, directors and senior officials	488	8.6	9.1	10.8
Professional	582	10.2	12.6	17.4
Associate professional and technical	556	9.8	9.9	12.7
Administrative and secretarial	609	10.7	11.7	11.4
Skilled trades	867	15.3	13.7	11.5
Caring, leisure and other service	587	10.3	9.9	9.4
Sales and customer service	525	9.2	9.3	8.4
Process, plant and machine operatives	661	11.6	10.8	7.2
Elementary	804	14.2	13.0	11.1

#### Economically Inactive:

Inactive	Total	Ward %	Walsall %	E&W %
All	3,014	32.4	33.9	30.3
Males	1,242	26.7	27.2	25.1
Females	1,772	38.2	40.6	35.5
Retired	1,503	16.2	15.0	13.8
Student (inc full time)	359	3.9	5.0	5.8
Looking after home/family	432	4.6	5.8	4.3
Long-term sick/disabled	508	5.5	5.2	4.2
Other	212	2.3	2.9	2.2

